

16 MIXED-USE ACRES

For more information, please contact:

Jon Rausch Executive Director +1 952 893 8251 jon.rausch@cushwake.com Luke Appert Executive Director +1 952 893 8238 luke.appert@cushwake.com Ben Drew Senior Associate +1 952 837 8553 ben.drew@cushwake.com



OAKDALE, MN 16 ACRES

Property Information

The subject property falls within the heart of Oakdale's primary mixed-use district. Located in the Southeast quadrant of I-694 & Hwy 5 provides for ultimate visibility and access. The property contains 16 acres and can be divisible to fit user/developer requirements.

The mixed-use land designation allows for a wide variety of uses. The flexibility will ultimately allow the City to work with developers to form a Planned Unit Development (PUD), where commercial, residential, and office uses are allowed. City sewer and water are readily available making the site immediately available for development.

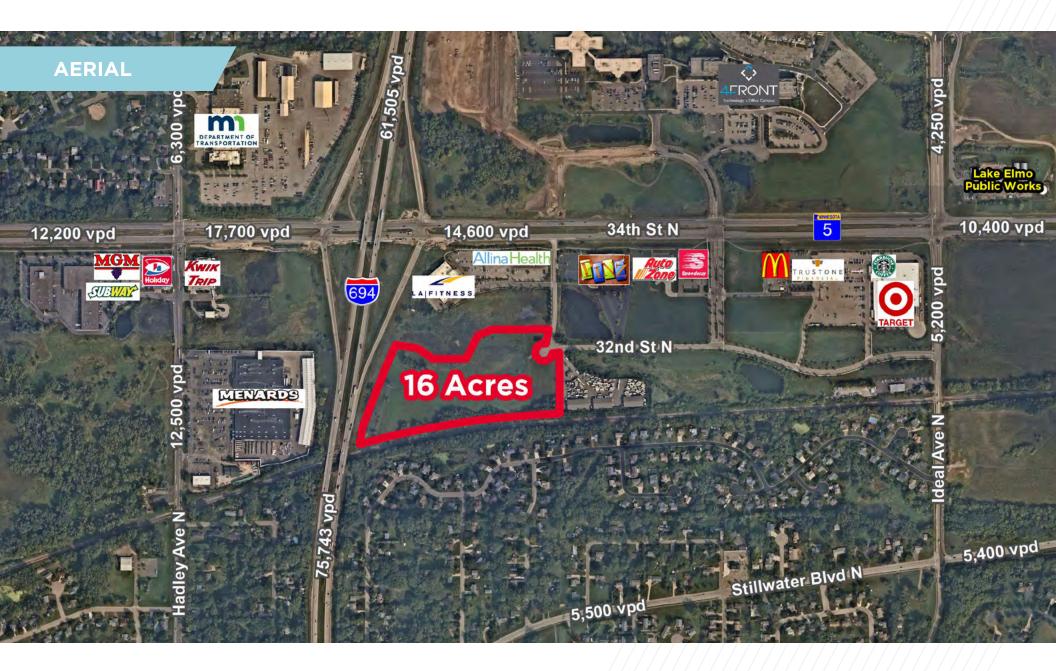
Parcel Size	16.01 acres
PID #	17.029.21.34.0040 17.029.21.34.0041
Total Tax	\$73,622



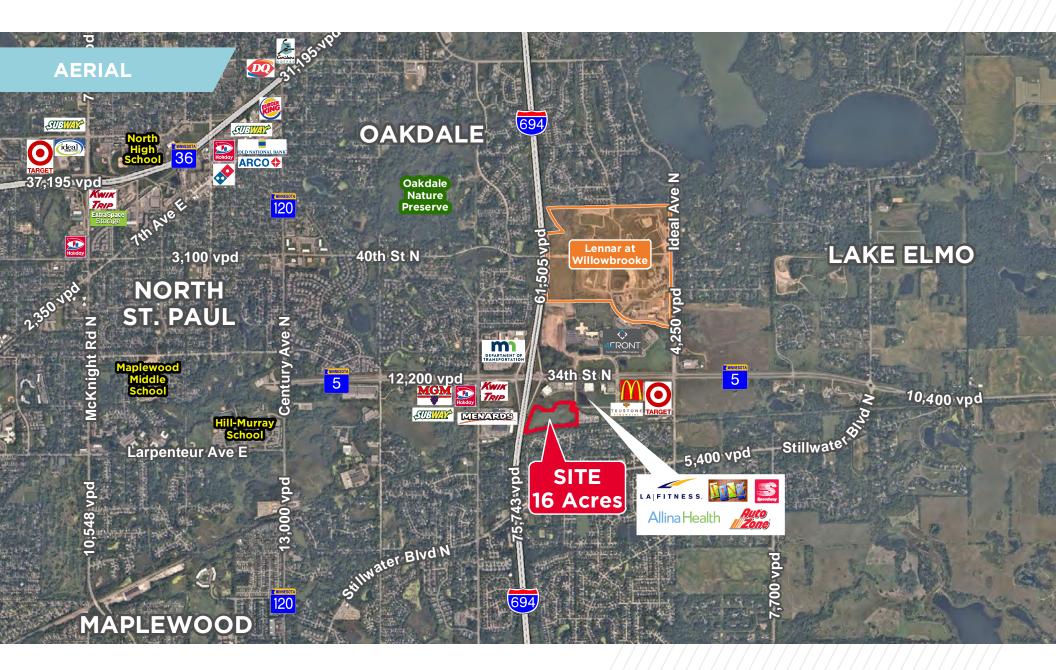
Demographics (2023)

	1 Mile	3 Miles	5 Miles
Population	6,188	62,377	185,352
Households	2,292	23,736	68,996
Average HH Income	\$106,454	\$106,104	\$107,432
Daytime Population	1,592	29,092	82,174





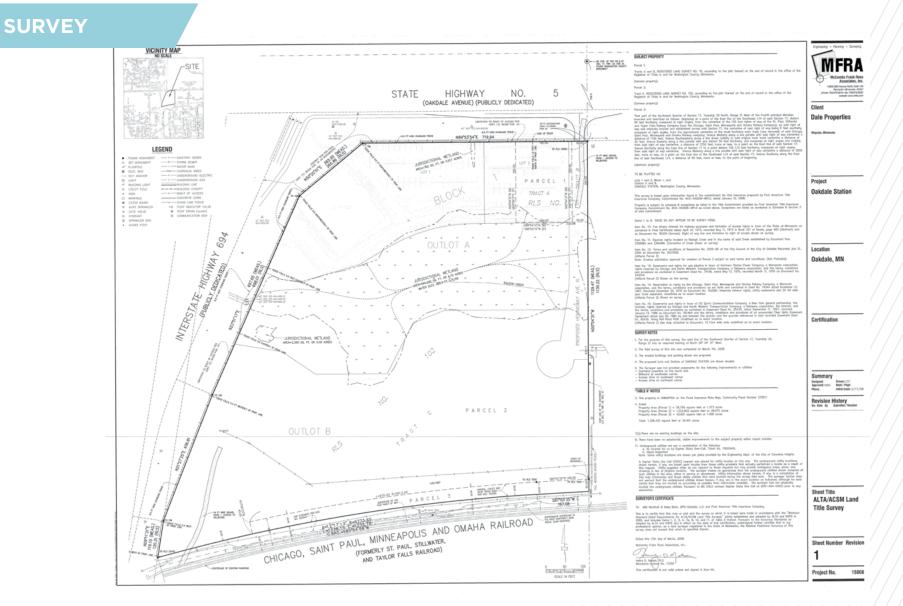




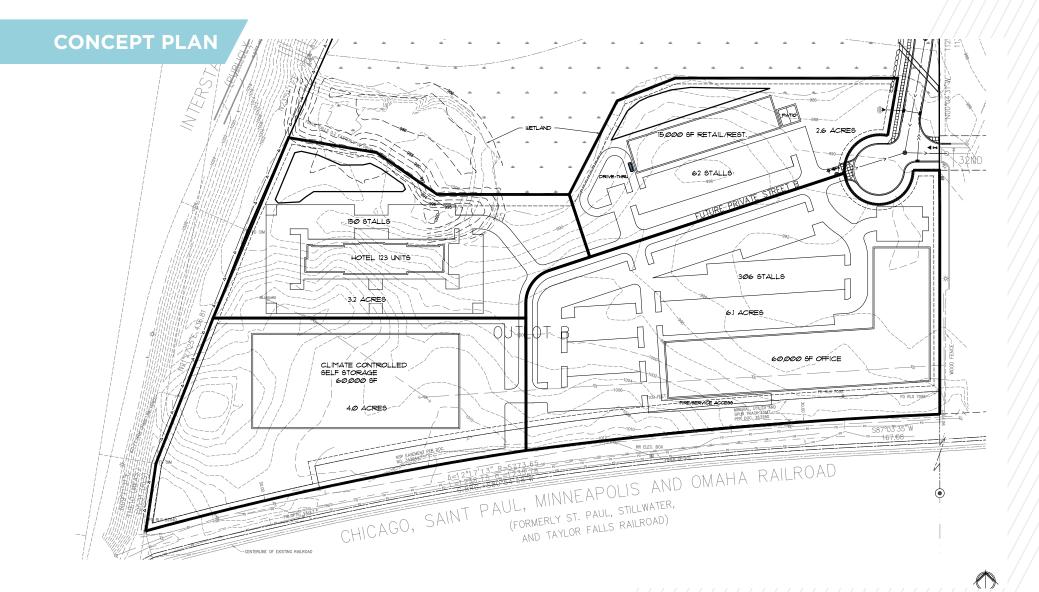




OAKDALE, MN 16 ACRES







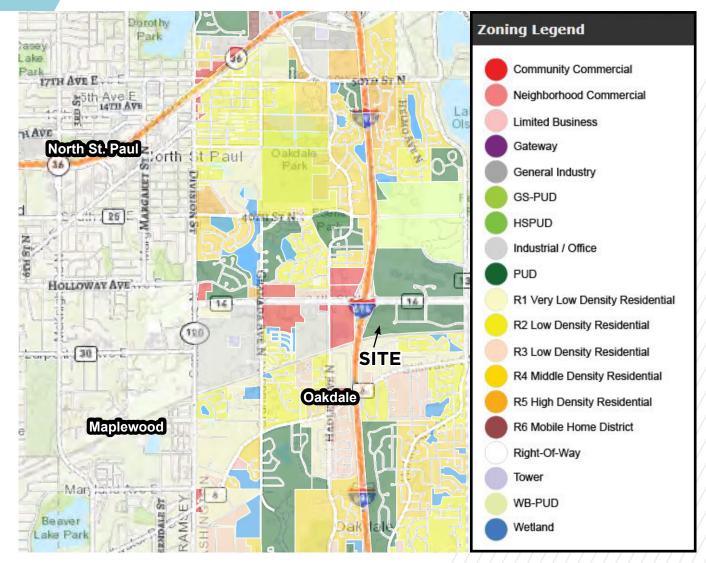


SITE PLAN

OAKDALE, MN 16 ACRES



ZONING MAP





FOR MORE INFORMATION, CONTACT:

Jon Rausch Executive Director +1 952 893 8251 jon.rausch@cushwake.com

visit us at: landmnwi.com

Luke Appert Executive Director +1 952 893 8238 luke.appert@cushwake.com Ben Drew Senior Associate +1 952 837 8553 ben.drew@cushwake.com

©2023 Cushman & Wakefield. All rights reserved. The material in this presentation has been prepared solely for information purposes, and is strictly confidential. Any disclosure, use, copying or circulation of this presentation (or the information contained within it) is strictly prohibited, unless you have obtained Cushman & Wakefield's prior written consent. The views expressed in this presentation are the views of the author and do not necessarily reflect the views of Cushman & Wakefield. Neither this presentation nor any part of it shall form the basis of, or be relied upon in connection with any offer, or act as an inducement to enter into any contract or commitment whatsoever. NO REPRESENTATION OR WARRANTY IS GIVEN, EXPRESS OR IMPLIED, AS TO THE ACCURACY OF THE INFORMATION CONTAINED WITHIN THIS PRESENTATION, AND CUSHMAN & WAKEFIELD IS UNDER NO OBLIGATION TO SUBSEQUENTLY CORRECT IT IN THE EVENT OF ERRORS.



WOODBURY